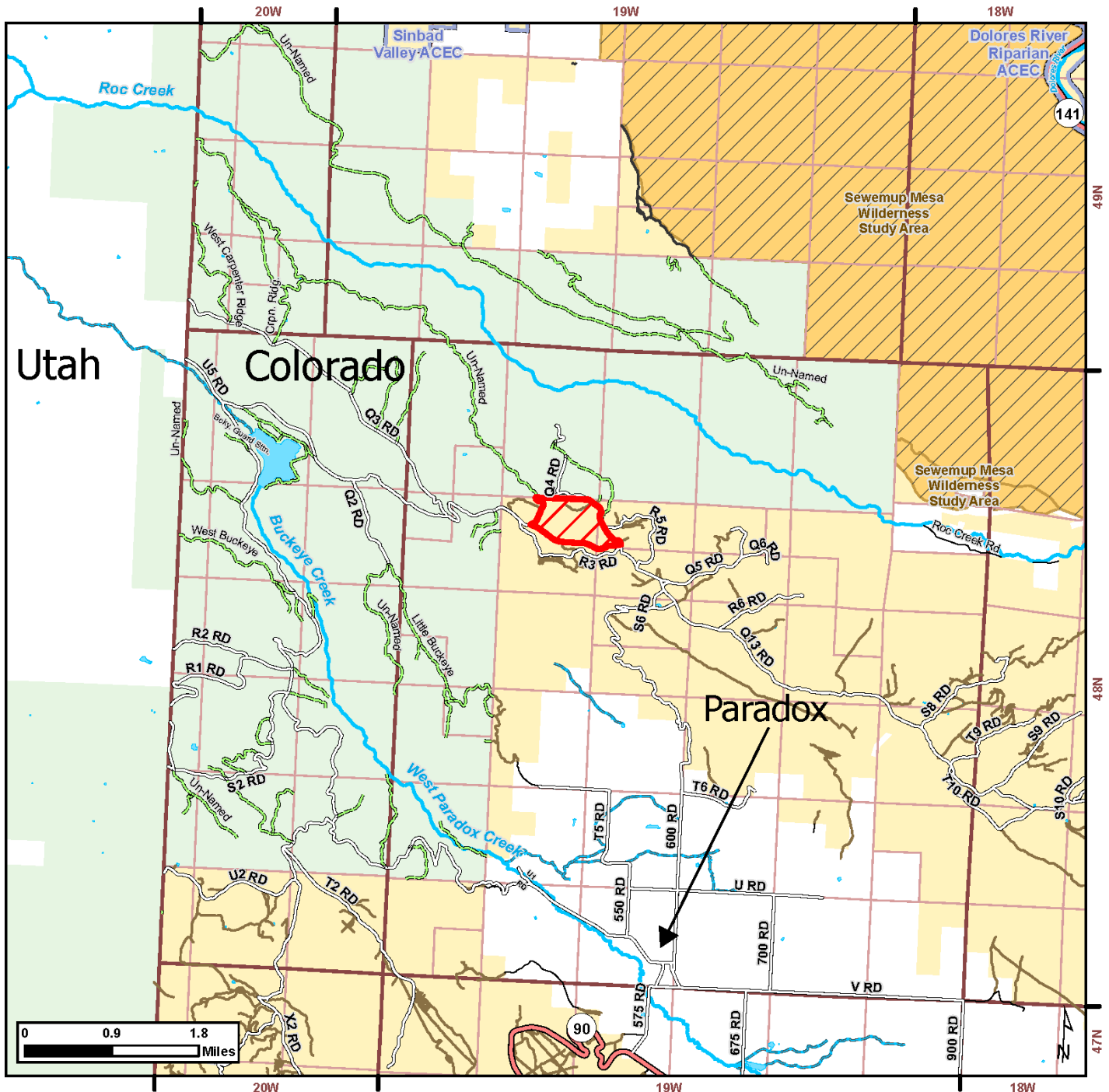








Carpenter Ridge: RX 2023

Uncompahgre Field Office



-  Carpenter Ridge RX: 192 Acres
-  Bureau of Land Management
-  Private
-  US Forest Service

Map Produced by BLM Uncompahgre Field Office Staff
 File: Carpenter Ridge RX
 Date: 8/31/2023
 Map Scale: 1:89,688
 Coordinate System: NAD 1983 UTM Zone 13N
 CO Reference System: U.S. PLSS NMM / 6th M

DISCLAIMER: No warranty is made by the Bureau of Land Management as to the accuracy, reliability, or completeness of these data for individual use or aggregate use with other data. Decisions in this document only apply to BLM lands. Routes depicted on non-BLM lands are displayed for information purposes only and do not grant access to non-BLM lands.

